Wilson Inlet Foreshore Flora Survey Annual monitoring sites May 2020





Acknowledgements

This survey was carried out by Wilson Inlet Catchment Committee Inc (WICC) with funding from the Shire of Denmark. These funds are allocated on the basis of contributing to achieving outcomes of the Wilson Inlet Management Strategy (WIMS).

The ground works were planned, supervised and led by local vegetation specialist Mark Parré. The Southern Aboriginal Corporation Ranger Team assisted with each transect and the quadrat, whilst also receiving flora survey training from Mark. Donna Carman from WICC took photos and documented field procedures. Shaun Ossinger from WICC provided mapping, field and technical support. Shaun recorded some of the methodology in action at the Poison Point transect and Cherryup quadrat sites for future training and promotional purposes.

Elke Reichwaldt from the Department of Water (DWER) (Albany) provided guidance on what will be the most meaningful data to collect for planning and future decision making regarding inlet water level effects on riparian vegetation.

Valuable assistance was provided by each member of the Ranger Team: Samantha Williams, Errol Eades, Shawn Colbung and Jackson Tovey. Having the right people in the field enabled easier confirmation of previous photo monitoring points.

2020 report prepared by Donna Carman of WICC.





Table of Contents

| Introduction | 4 |
|---|----|
| Aims | 4 |
| Methods | 5 |
| Transect Results | 7 |
| Poison Point | 7 |
| Prawn Rock Island | 10 |
| Hay River | 14 |
| Youngs Lake | 18 |
| Quadrat Results | 23 |
| Recommendations | 31 |
| Transects | 31 |
| Quadrat | 31 |
| General Comments & Future Surveys | 31 |
| Conclusions | 32 |
| Appendix 1: Poison Point Transect Data Sheets | 33 |
| Appendix 2: Cherryup Quadrat Data Sheets | 35 |

Introduction

Annual Surveys have been initiated in response to observations of detrimental changes to foreshore vegetation health. This is thought to be tied in with extended periods of inundation when the sandbar at Ocean Beach isn't opened in lower rainfall years. These are intended as a supplement to the established surveys at 16 sites done every 5 years. It had been previously noted that when the fringing plants are damaged, less protection is afforded to the next layer of riparian vegetation through exposure, erosion and the potential for weed invasion in these disturbed areas. Some species of foreshore vegetation are particularly vulnerable to prolonged saline and / or highwater effects. To inform management decisions it was deemed ideal to obtain data that might explain some of these changes.

Aims

- To provide the beginning of a portfolio of photos and other data that can be compared between years at four specially selected sites.
- To complement the full surveys done every five years (2011, 2016 and next in 2021)
- To establish a quadrat survey site. It is proposed this will provide finer detail on inundation effects.

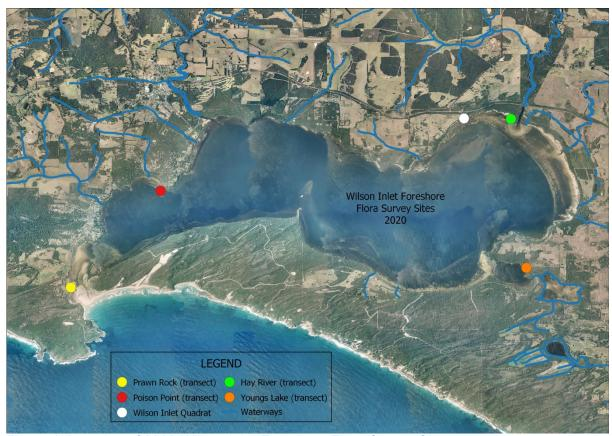


Figure 1: Location of 2020 Wilson Inlet Foreshore Flora Survey Sites

Methods

TRANSECTS

Four sites were chosen from the 2016 Wilson Inlet Foreshore Flora Survey to best represent any changes that might be occurring. They are gently sloping, easily accessible and will likely give a good snapshot of inundation effects.

Prior to field work, comparative photos were summarised into a single A4 page for each of the 4 sites for ease of use in the field. On each page we had 3 photos: Inlet peg looking inland, looking left, looking right; Land peg looking back to inlet, looking left, looking right. The left and right are noted as compass directions for each specific location. Other 2016 site data and comments were also summarised for field use.

All four transects were located onsite by comparing photos from the 2016 survey. GPS can be used for initial approximate location if needed prior to photo ID.

Each transect has 2 pegs: inlet and land. These create a 20m transect line approximately perpendicular to the inlet foreshore at each site. The inlet peg location was located first. A tall jarrah stake was hammered into the ground at this point for the duration of survey activities. The stake has easy-to-spot fluoro pink paint on its top section (see cover photo).

Heading inland, the photo comparison is repeated, this time with the pink of the jarrah stake assisting with location if line of sight was able to be made through the vegetation. Another pink-topped tall jarrah stake was hammered into the ground. A tape was run between the two stakes to ground truth the 20 metres and to provide a directional line for photos. Care is taken to keep the tape line vertically and horizontally as straight as possible, and to prevent stretching if using a plastic tape.

Once these two pegs are in place, the 3 photos for each of the inlet and inland peg can be taken. If space permits due to vegetation and water level constraints, each photo needs to show the peg and the ground vegetation in the foreground, as well as the tape line and if possible the peg in the distance. Checking that distinguishing upper storey features are also captured and lining up with points in the landscape. Cross checking to previous year survey photos continues to be crucial at this point.

Comments from the previous year survey were read on site to provide a focus for any further comparisons to check and field notes to record.

At Poison Point only: Carry out flora survey using data sheets. For each metre along the transect, flora data was recorded for 2 sq m, being 1 sq m either side of the tape. (See Appendix 2). Only 1 site surveyed in this way due to time constraints and funding. Poison Point was chosen as a good capture of species occurrence over the 20m. Also, no data sheet has been done previously for this site.

Remove jarrah pegs. Some locations had small white, durable plastic star pickets put in place almost to ground level if it was deemed a location where they might outlast people, vegetation and fluctuating water levels.

Morley Beach was initially chosen as one of the 4 sites for the ongoing annual surveys. As road works were known to be in the area, a quick inspection on the afternoon before the survey was scheduled found access to be too onerous with the number of people to co-

ordinate (access only through private property with permission required to drive through paddocks of unknown condition). The nearby Youngs Lake survey site was substituted.

QUADRAT

A gently sloping site was chosen with representatives of mature plants species, seedlings and rushes. Approximate orientation being N-E-S-W.

A 10m x 10m quadrat was marked out with tall white durable plastic star pickets. These were replaced once the work was finished with a short version that were left onsite. It is in a low use area so disturbance by the public is unlikely.

Two sides were marked out with 3 pegs, before a diagonal was used to cross check correct angles of corners. This was done with a pre-marked string. The 4th peg was then confidently put in place. The GPS location recorded of the first corner (southeast) was taken.

Keighrey field survey forms were used (see Appendix 2).

Three photos were taken at each point, 2 looking along each tape line direction and 1 diagonal across the transect. Once again, having the peg & tape in shot as well as adjacent low growing vegetation, while lining up with distinguishable features in the vegetation and landscape that are highly likely to be present in annual returns. Horizontal and vertical photos were taken to show the health at both ground and canopy level.

Photos were taken above approximately 1m² at three locations along the south and west tape lines. These photos included the tape measurement location This sampling is to show seedlings and species known to be affected by salinity and other inundation effects.

Transect Results

Poison Point

Date of inspection: 4/5/2020

Land peg S34.99133 E117.35429 Inlet peg S34.99139 E117.35405 (first Transect Survey Form done 2020)

Observations and field notes

- Both pegs missing. Stub of inlet peg located. Most likely broken off by wave action.
- New pegs using short white star pickets driven within 7cm of surface so as not to accumulate debris while inundated.
- Transect form filled out.
- Of significance is the priority conservation species Selliera radicans located near the inland peg.
- Shaun filmed transect set up for future instruction and promotion.



Figure 2: Location of Poison Point Transect

POISON POINT INLET PEG

Poison Point Inlet peg S34.99139 E117.35405

From inlet peg looking to land peg



Poison Point Inlet peg S34.99139 E117.35405

From inlet peg looking West



Poison Point Inlet peg \$34.99139 E117.35405

From inlet peg looking East



POISON POINT LAND PEG



Wilson Inlet Foreshore Flora Survey - 2020

Prawn Rock Island

Date of inspection: 4/5/2020

Land peg S35.02494 E117.32808 Inlet Peg S35.02486 E117.32808

(not in 2011 survey)

Observations and field notes

- Inlet peg missing. Inland peg located: a lightweight green camouflaged tall peg.
- Transect form not redone. About 0.5 m 0.7m of sand has built up over the first four metres of the transect line from the inlet end. Marram grass has colonised this.
- Melaleuca cuticularis planted in 2011 are growing slowly.

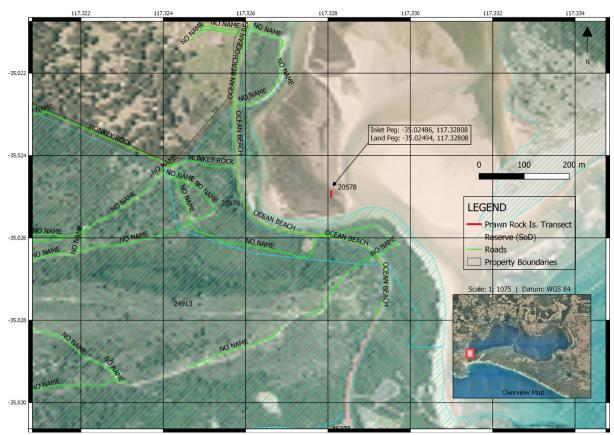


Figure 3: Location of Prawn Rock Island Transect

PRAWN ROCK ISLAND INLET PEG

Prawn Rock Island Inlet Peg S35.02486 E117.32808

Looking along transect from inlet peg to land peg



Prawn Rock Island Inlet Peg S35.02486 E117.32808

Looking North across inlet peg



Prawn Rock Island Inlet Peg S35.02486 E117.32808

Looking South across inlet peg



PRAWN ROCK ISLAND LAND PEG

Prawn Rock Island Land peg

S35.02494 E117.32808

At land peg looking towards inlet peg



Prawn Rock Island Land peg

S35.02494 E117.32808

Looking Southwest from land peg



Prawn Rock Island Land peg S35.02494

E117.32808

Looking South East from land peg



PRAWN ROCK ISLAND PHOTO TO MATCH 2016 DATA

Prawn Rock Island ((2020) Land peg

Land peg S35.02494 E117.32808

Looking Northwest from land peg

This view is in a line that is the continuation of the transect looking further inland



Prawn Rock Island (2016) Land peg S35.02494

E117.32808

Looking Northwest from land peg



Hay River

Date of inspection: 4/5/2020

Land peg S34.96961 E117.46075 Inlet Peg S34.96964 E117.46061

Observations and field notes

- No inlet peg. New peg established based on land peg. It is not in the same location as the 2016 peg as that was set at 14m instead of 20m due to inundation.
- The new inlet peg is a white durable plastic star picket that has been driven in to 5cm above the surface.
- The Juncus kraussii has declined further since 2016 despite plantings.



Figure 4: Location of Hay River Transect

HAY RIVER INLET PEG

Hay River Inlet peg S34.96964 E117.46061

Looking towards land peg



Hay River Inlet peg S34.96964 E117.46061


Looking North West from inlet peg



Hay River Inlet peg S34.96964 E117.46061


Looking South East from inlet peg





Wilson Inlet Foreshore Flora Survey - 2020

HAY RIVER EXTRA 2011-2016-2020 COMPARISON



Youngs Lake

Date of inspection: 5/6/2020

Land peg S35.01482 E117.46534 Inlet Peg S35.01488 E117.46521

Observations and field notes

- Inlet peg missing. Reset from photos and land peg.
- 2016 inlet peg was left in place at 14m.
- Agonis flexuosa that was not well in 2016 is now dead.
- Not many weeds in zone of inundation.
- Watsonia sp and Gladiolus undulatum are at high water mark and at extra photopoint shown at the end of this section.

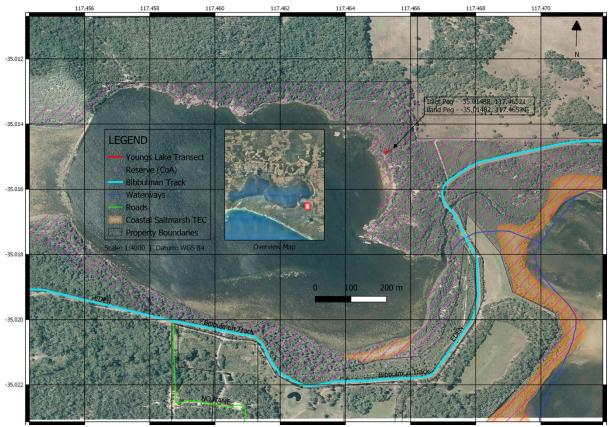


Figure 5: Location of Youngs Lake Transect

YOUNGS LAKE INLET PEG

Youngs Lake Inlet Peg S35.01488 E117.46521

Looking towards land peg.



Youngs Lake Inlet Peg S35.01488 E117.46521

Looking north



Youngs Lake Inlet Peg S35.01488 E117.46521

Looking south



YOUNGS LAKE LAND PEG



YOUNGS LAKE EXTRA PHOTO POINT (following 2016)

Youngs Lake Taken South East of land peg looking South from GPS location S35.01484 E117.46542

Seedlings of Gladioli undulatum & Watsonia spp present.





Wilson Inlet Foreshore Flora Survey - 2020

Quadrat Results

Date of establishment: 5/6/2020

10mx10m

GPS coordinate of SE peg: S34.96941 E117.44674

Quadrat site below Cherryup. Access from where the Mundabiddi track crosses the highway east of Sunny Glen Rd. Parking is available on the inlet side of highway. Follow the track until it veers southwest then follow an access track to inlet.

Observations and field notes

- Location of quadrat was chosen to include a wide range of species being present in the zone of inundation including *Callistachys lanceolate*, *Taxandria juniperena*, *Melaleuca raphiophylla*. Some mature specimens of these are in the quadrat.
- The northern half of the quadrat is established *Lepidospermum offusum*, 1-2m tall.
- Beneath the Foreshore paperbarks there is some recruitment of native seedlings including Callistachys lanceolata and Bilardiera fusiformis. These seedlings are sensitive to inundation and saline intrusion.
- A large Acacia melanoxylon is to the north of the quadrat.

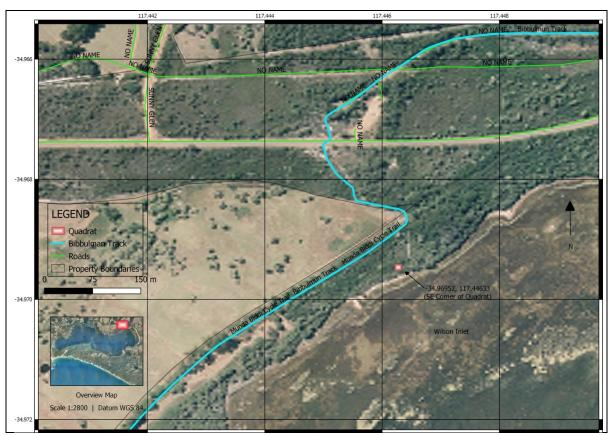




Figure 6: Location of Cherryup Quadrat

CHERRYUP QUADRAT SOUTHEAST PEG SE peg Looking West



CHERRYUP QUADRAT NORTHEAST PEG NE peg Looking South NE peg Looking West NE peg Diagonal view

CHERRYUP QUADRAT NORTHWEST PEG NW peg Looking East NW peg Looking South NW peg Diagonal view



CHERRYUP QUADRAT SQUARE METRE SAMPLE PHOTOPOINT 1 of 3

4m west of SE peg (south side of quadrant)

Ficinia nodosa adjacent to 4m mark

Billardiera fusiformis & Callastachys lanceolata seedlings present



SQUARE METRE SAMPLE PHOTOPOINT 2 of 3

2m north of SW peg. (west side of quadrat)

1x Callistachys lanceolata seedling

Weed: Gladiolus undulatus (small)



CHERRYUP QUADRAT SQUARE METRE SAMPLE PHOTOPOINT 3 of 3

3m north of SW peg (west side of quadrat)

2x Callistachys lanceolata seedlings



Recommendations

Transects

Using the three photos for locating the pegs worked very well. Tall plastic pegs were often missing and replaced with short plastic pegs where able. The type of peg to use in the future needs consideration when reviewing detail for the 2021 survey.

Youngs Lake

- Move inlet peg further inland as little to no benefit being amongst rocks. This will
 require a corresponding movement inland of land peg. Current land peg site could
 remain as an extra monitoring point along the new transect. This can be considered
 when doing desktop planning for the 2021 survey, with a final decision being made in
 the field.
- A potential sleeper weed *Gladiolus undulatus* (wavy gladioli) exists around the inlet. It is persisting at Youngs Lake along with some *Watsonia spp*. Control at this stage while they are in relatively low numbers is ideal.

Quadrat

Its recommended the quadrat have 3 standardised visits per year for the 3 overhead 1m² photos and other data to be meaningful. These need to be at predicted water level changes and can be linked to DWER water height data:

- 1. pre winter rains, ie prior to inundation
- 2. pre bar opening ie during inundation
- 3. after bar opening. As soon as practical after the water level has dropped.

Vertical view quadrat photos were taken to complement the horizontal. The point of this is to capture inundation effects on mature trees. A clear view of treetops with either green leaves or dead twigs is ideal. These need to be replicated to show mature tree health over time. Vertical photos from quadrat are stored electronically.

Watch for Acacia melanoxylon seedlings from the mature tree to north of quadrat.

General Comments & Future Surveys

It is recommended the data sheet templates be reviewed in time for the 2021 five-year survey. The 2021 survey would ideally be done in March with survey sheets reviewed and a new version finalised well beforehand. This review would include improved standardised points and recording across and within all sites, to set things in place for the coming years.

There is value in the same team who did the field work writing the report too. Ongoing discussions as things come to light on the most suitable way to present data and findings. With the overall aim to not only present a snapshot of 2020, but to add to a long term picture of foreshore vegetation changes that can be cross referenced with water level data. To this end, its about being able to compare one year to the next primarily through photos, and to identify trends over several years. With a standardized template it might not be so important to have the continuity of field data collection and report writing personnel.

With 16 sites coming up to be visited in 2021, it is recommended to get into a rhythm with the transect photos:

At each peg end take

- 1. inlet transect photo looking along tape line first
- 2. then left, then right
- 3. repeat for land peg

Similarly for quadrat: left string line, right string line, diagonal, then repeat for vertical pics. The repeated order provides an extra element of certainty when cross checking notes with photos. When photographing, keep in mind the purpose of the data captured as well as duplicating previous years' view.

The photo quality in this report may be adequate to locate photo monitoring points and do most comparisons, but some detail may be required from the higher res original photos. These are to be stored with WICC, with access to be made available to DWER and Shire of Denmark as required. It is recommended long term that an arrangement is made for the photos to be stored in at least one other community based location. Photo ID on the WICC server needs to be cross referenced to the reports with similar naming conventions used.

It is recommended to have a collection of printed normal photo size for future comparisons. These would need to be laminated or similar quality for long term use in the field. This will be discussed in the planning sessions for the 2021 survey as the reset and standardized version of reports into the future.

With 2021 being the next full 5 year survey visiting all 16 sites, planning consideration will need to be given to the nature of pegs to be used. The current system will need modifying as its not practical to go looking for pegs each year, and to a degree misses the point of 'permanent' locations. The resultant report and field locations need to be in a format that is useful and accessible to anyone wanting to check sites and store data at any time in the interim due to environmental or other conditions.

Ideally the City of Albany would contribute funds towards both the annual and five-yearly surveys, via a financial commitment to the WIMS of which they are stakeholder. It is unlikely this will happen in the short term due to reported covid-related reduction in revenue. The conversation has been initiated with the city's environmental officer Yvette Caruso during the 2020 WIMS review meeting.

Conclusions

The process and results are valuable. They are providing baseline data for future decision making through comparing photos and field note summaries. The surveys are only useful if we are gaining data that can show something and collected often enough to see why changes occur. Minor changes to data recording and presentation are to be standardized for future surveys beginning March 2021.

Appendix 1: Poison Point Transect Data Sheets

Monitoring Collection Data Sheets

Wilson Inlet Foreshore Fringing Vegetation Survey Template

| Date: 4.3.20 ID: Location: POISON POINT | Size: 20m x 2m |
|---|--|
| Shore end Lat/Long: 5 34 99139 E 117-35405 | Inland end Lat/Long: 534-99133 E117+35429 |
| Soil Type: Colour: Dark Brown Texture (s/Vc): Clay, sitt, organic muttar (sand/loam/clay) | Survey Project Officers: Mark Parré, Donna Marie Carmen |

| Cover Abundance Value | Description |
|-----------------------------|---------------------------------------|
| 1 | one-a few individuals |
| 2 | uncommon and < 5 % cover |
| 3 | common and < 5 % cover |
| .4. | very abundant and 5 % or 5-20 % cover |
| 5 | 20 - 50 % |
| .6 | 50 - 75 % |
| 7 | 75 - 100 % |

| Bushland Condition Value | Description |
|--------------------------------------|--|
| Very Good - Excellent (VG) (4) | 80-100% Native Flora Composition. Vegetation structure intact or nearly so. Cover/abundance of weeds less than 5%. No or minimal signs of disturbance |
| Fair - Good (G) (3) | 50-80% Native Flora Composition, Vegetation structure modified or nearly so. Cover/abundance of weeds 5-20% any number of individuals. Minor signs of disturbance: |
| Poor (P) (2) | 20-50% Native Flora Composition. Vegetation structure completely modified. Cover/abundance of weeds 20-60% any number of individuals. Disturbance incidence high. |
| Degraded (D) (1) | 0-20% Native Flora Composition. Vegetation structure disappeared. Cover/abundance of weeds 60-100% any number of individuals. Disturbance incidence year block |

Common vegetation species and their

| Md | Melaleuca densa | CI | Callystachys lanceolatum | La | Lobelia alata | 17 |
|----|---------------------------|----|-----------------------------|----|---------------------------|----|
| Mc | Metaleuca cuticularis | Af | Anigothanthos flavidus | Cc | Centella cordilatium | |
| Mr | Melaleuca raphiophylla | En | Ficinia nodosa | Le | Lepidosperma effusum | |
| Ec | Eucalyphus cornuta | Jk | Juncus krausii | Bh | Billardiera fusiformis | |
| Но | Hakea oleifolia | Jp | Juncus paticius | Df | Desmockxtys flexuosa | - |

General Comments/observations:

| Transect ID: SPECIES | Shoreline end | ABUND BUS | ANCE and HLAND DITION | Project Officers: Made Powers SPECIES | WATER |
|-------------------------|------------------|----------------------|-----------------------------|---------------------------------------|-------|
| Juney Kray | eV. | 1 | 1 | Samphin | |
| Samphine | 211 | A-7 B-VG- | P | | 0 |
| | | B= V/5- | v | | - 1 |
| Samolus repe | [].2 | A= 7 | 7 | Samphire | V |
| Samphue JK | | 8-V6 | VG | | |
| Samphere | - | 3 7 | | S | |
| JK | | 3 A_ 7 | 7 | | |
| S R | | B= VG | V6 | | |
| JK · Mc | | 4 7 | 7 | 5 | |
| JK · Mc | | Δ | | | |
| COP Q | | B= V6 | V6 | Me S SR Me | |
| me | | 5 _ | 7 | me | |
| SR | | A=7 | G | 5 | |
| 5 | | B= G | G | J. S. C. | |
| Mc | | 6 A= 7 | 7 | M c 30 | |
| SE | | B= G | 6 | 9 | |
| 5 | | 7 | - 6 | 5 | |
| nc nc | | A= "7 | 77 | -3 | 1 |
| | | B= V.A- | VG | | |
| Mc | | 8 | | 5 | |
| ₹ 5€ | | A= "7 | 7 | SE | - |
| | | B= G | G | | |
| S. | | 9 | 7 | \$ | |
| ? | | A- 7 | VG | | |
| | | B= V.F | _ | MC | |
| (Marc. 5) | | 10 7 A= 7 | 7 | - 10 | |
| | | β= ¢ | G | | |
| (Mà DEAD) SR ? | | | _ | me mo | |
| (Ma DERU) SK . | | 11 A= フ | 17 | | |
| | | B= G | 6 | | |
| (goss Mg) JK | | 12 | 7 | mò | |
| 58 | | A- 7 | 1 | Sk | |
| | | B= G | G | 5 SK | _ |
| SR W | | 13 7 A= 7 | 7 | | |
| | | B= G | G | OK. | |
| 6.0 | | 14. | 1.0 | Ma | |
| S.R. JK | | A= 7 | ーフ | Me JK SR | |
| JW | | B= VG | VG | | |
| Mc (smell) | See . | 15 | | JK 350 | |
| FIC COMPLETE | | A= " | 7 | | |
| | | B= VC- | VG | | |
| JK | | 16 A- 7 | 7 |)k | |
| 312 | | | we. | | |
| | | B= VIG | V6 | 114 | |
| JK SK | | 17 ¬7 A= | 7 | SK. | |
| | | B=VG | VG | 31 | |
| 20 | | 18 | | | |
| Mo Couch gra | 11 | 18 A= 76 B= V6 | 1.7 | | |
| Couren gra | 20 | B- V6 | ViG | | |
| Decay of May | | 19 _ | | My WC | |
| T-IV | | 19 A- | 7 | | |
| | | B= VC | 146 | 40 | |
| Sellevia rad | | 20 7 A= 7 | 7 | m) JK FN | |
| Gallania Ma | icans | A= VG | 1. | | |

Note: Samolus repens (white star flower) confused with weedy shiny leaved plant, possibly Rhagodia baccata.

Sheet 2 of 2

Appendix 2: Cherryup Quadrat Data Sheets

| P5.5.20 M. Parré R | Mark Shaw Shaw SAM Errol Dong |
|---|-------------------------------|
| 1111001E | ERS |
| | RS |
| 1. LOCATION of the QUADRAT/SAMPLE POINT | |
| | |
| | |
| | Heritage trail |
| | |
| | |
| | Quadrat |
| | |
| Wilson I | nlet Foreshore |
| r. | 9 |
| 5 34 969 | 41 E167 44674 |
| √ 0. W. | ark P. |
| | (alter necessary eg. |
| Topographic position | (circle |
| | |
| | |
| X | |
| Inlet perman | ent |
| | |
| | SE(S) |
| steep | gren |
| 6and) | |
| | 10% |
| 6and) | |
| (and) / lype later te | 10% |

Vegetation Survey Sheet 2 (From Keighery 1994.)

3. VEGETATION STRUCTURE AND COVER

For each layer record – appropriate growth form, cover class (see below) and dominant species in their order of dominance, up to a maximum of 3 species. If more than 3 species are obviously dominant record as many as appropriate to describe each layer. For INVIS record max, height of layer 2. % crown cover to nearest 5%.

| | Cover Class | 2 - 1 | 0% 10 | - 30% | 30 - | 70% | over 70% | |
|-----------------------------|--|---------------|--------|---------------|---------|---------|----------|----------------|
| | | TREES | | | | MALLEE | 5 | |
| | over 30m | 10 - 3 | 30m | und | ar I Dm | over an | , | under 8m |
| GROWTH FORM | | | | - - | 4 | | | 30# 10# |
| COVER | - | | 1. | - | T- | WUY | • | AND LAND |
| DATA: | | _ | —,⊢ | | | | ∟.∟ | |
| DEVEN HOME HISBH Y CLOMM | | | | | | | | |
| DOMINANT SPECIES | | | N | | + | | | |
| SPECIES. | | | | 1 | | | | |
| | | | _ p | 1el ro | ρ | | | |
| | | SHRUBS | | | | | SHRUBS | |
| | aver 2m | | | 2m - 1 | m | | under | 1m |
| GROWTH FORM | | | | * | | | | 2m |
| COVER CLASS (NO | | | | _ | | | , ,, | |
| PROFE & CROWN | | | | | | - | | |
| DOMINANT | Broom | - | | | | - | | |
| SPECIES | DIODWY | - | _ | | | - | | |
| | | _ | | | | _ | | |
| | GRASSES | $\overline{}$ | HERBS | | 250 | DGES | OTH | R (eg. ferns) |
| | | +- | HENDS | $\overline{}$ | 361 | 1. | OIM | ik (eg. terns) |
| GROWTH FORM | W ## | SK. | F ** 1 | 4 | 50 W | ann W | | , |
| CENTAR CENTS /RD | | | | 1. | | 14 | - | 1 |
| PROBLEM SALES | | | | \dashv | | | | |
| | Annual wast | Lob | ala | + | Bau vu | | Cont | alla Can |
| SPECIES | The state of the s | Sam | rep | \vdash | Fic nec | | Cent | ella (gc) |
| | | | | | | | | |

| 4. VEGETATION | COND | TION (see Keig) | nery 1994 in Appe | endx 4 of PBP NAIA Templates) | |
|---------------|--------|-----------------|---------------------|-------------------------------|--|
| 1 'PRISTINE' | | | ive reasoning for a | | |
| 2 EXCELLENT | \top | Native | Sopolina | recruitment | |
| 3 VERY GOOD | 1 | 142-11-02 | See and | . coment | |
| 4 GOOD | \top | 1 | | | |
| 5 DEGRADED | | | | | |

From 'Bushland Plant Survey' written by B. Keighery (1994) and published by the Wildflower Society of WA (Inc.), PO Box 64 Nedlands WA 6008.

| Pour in print in the print in the second of | These columns print trains (Figure 1995) and training print trains (Figure 1995) and training print training (Figure 1995) and training print training (Figure 1995) and training print training print training (Figure 1995) and training print train | Dalabase SITE No Bocord on shoot | idni s numbe | . zi | duired | | |
|--|--|---|--------------|---|-----------|---|---------------------------|
| TIO ID SHRUBS CONL. Non the created No No Heress Cont. No No Heress Cont. No No Heress Cont. No Heress Hanluck of the cont. No Heress | House density and services of the services of | П | | | | 1994) and published by the Wildflewer St. WA (fact.) PO Box 64 Neddands WA 600 | B. Keighery Scriety of |
| Adduct opener Hers Adduct opener Adduct opener Hers Adduct opener Hers Adduct opener Hers Adduct opener Hers Adduct op 19 Adduct o | Annual gent September Sept | П | - | SHRUSS (COST.) | | | |
| CRASSES Annual gents Annual gents Friedrich Fr | GEASSES Admired of one of the second of the | | ٠ | - | | HEFSS [COUR.] | - |
| Admired spares Admired spares Freinia Problem Freinia | Admiral graps Admiral graps HERSS Lobelia alaba Person Samplus repus Samplus | | 1 | | | | |
| GRASSES Admid gets Admid gets Escribs Ficinis nebrs Escribs Escribs Ficinis nebrs Escribs Esc | CRASES Annual opener Annual opener Ections Ections Percian nebras Councilla for for for for for for community School 2 of first table temportes; Concommunity title for for community | la loura matchiant. Ila | 5 | | | | _ |
| GRASSES Admid good HERS Lobelia alata Cautalia senores Community Controlled for the community Community Controlled for the controlled for t | Adduct of the state of the stat | Total Source | 1 | | | | |
| GRASSES Annuel grass Annuel grass Annuel grass Explain ne to a process Explain ne to a process Explain ne to a process Explain and an a process Saundlus repears Saundlus repears Saundlus se pages Saundlus se pa | CRASSES Annual ounce Annual ounce HERSS HERSS CANTOLLO COLOR SAUTOLLO S. 19 SCANTOLLO S. 19 SCANTOL | OHIO DE LOS | 1 | | | | |
| Hepss Gensses Annuel outer Hepss Hepss Lobelia alata Saunalus ce pe as Saunalus ce | Gends 2 of 198 in it imports: Corner Corner | | + | | | | |
| GRASSES Annual georg Annual georg Lobelia alata HERS Lobelia alata Samalus cepens Samalus cepens Samalus cepens (b) Samalus cepens (b) Samalus cepens (b) Samalus cepens (b) | Hanuel glack Annuel glack Lobelia alata Sautelia Ge 5 Sautelia Ge 6 Sautelia Ge 7 Sautelia Ge | 1555 | | | | | |
| HERS Annuel graff Lobelia alata Saunalus cepans | GRASSES Admired outer Lobe in a lata Sauralia alata Sauralia se 19 (600 Community tiles 8 on icon community) | | | | | | |
| HERES Lebelia alata Savalus se pers S | HERS HERS Lobelia alata Lobelia alata Saunalus ce pars Saunalus se presidente de la comunity tiles des leon comunity Sentalis semerations | | | 20077400 | | | |
| Hanuel grace 1. 1. 1. 1. 1. 1. 1. 1. 1. 1. 1. 1. 1. 1 | HERSS HERS HER | | | CEASSES | | | |
| HERESS LOBELIA Alata Sauralia alata Sauralia (sp. 19) Sauralia (sp | HERES | | | gla | | | |
| HEPSS HEPSS HEPSS HEPSS Lobelia alah Samalus cepans Sauralus cepans Sauralus cepans Sauralus se pens Sauralu | HEPES HEPES HEPES Authority files for icon community files if on icon community files if on icon community files if on icon community files is a famority files in its immortant. | | | | | | |
| HEPES HEPES Lobelia alata Lobelia alata Saunalus cepans Saunalus cepans Saunalus se, 19 Kor Community (tics if an icon community) | HERES Lebisores Lobelia alata Samolus reports Samolus reports Samolus reports Mortion community Samolus energy Samolus reports Samolus reports Samolus reports Samolus reports Mortion community The pieces of Pricing Control The pieces | 200 | | - Y . | | | |
| HERSS Lobelia alata Samolus cepens Samolus cepens Samolus cepens Samolus cepens Samolus cepen | HERS HERS HERS Abelia alata Samalus report Samalus server Samalus server | - 1 | 1 | | | | |
| HEPBSS Lebelia alata Baumalus cepeds Samalus cepeds | HERES Lobelia alata Sauralla (sp. 19 Sauralla (sp. 19 Sauralla (sp. 19 Sauralla (sp. 19) (b) (concerning tits 8 on ion community (concerning tits 8 on ion community | - 1 | > | | 360GES | | |
| HERSS HERSS Lebilia alata Samalus cepeds S | HERSS Lobelia alata Samolus cepens | | | | 2 | | |
| HEPBS Lobelia alata Samalus cepans Sauralus cepans Sauralus cepans Mb/ Sauralus cepans Loc Community (tics if an icon community) | HERES HERES Lobelia alaha Sawalus cepas Sawalus cepas Sawalus cepas MA V Sawalus cepas Sawalus cepas Table de la community Concomminity tites if an icon community | | | | 1 | 6 | |
| HEPES Lobelia alata Samolus cepens Samolus se, 19 Kbi Kon Community (tics if an icon community) | HERBS Lobelia alata Samalus cepens Sauralus cepens Sauralus cepens Sauralus cepens (b) Con Community (tick if an icon community) | | | | 200 | Decord | 1 |
| HEPBS Lobelia alah Samalus repons Samalus repons Samalus So. 19 Samalus So. 19 Icon Community (tics if an icon community) | HEPBS Lobelia alata Samalus repeas Savalus se, 19 Savalus se, 19 Tean Community fles for icon community Pends 2 of FBP 1 sala templates | | | | 0 | CALTURE UM | - |
| Samolus cepens Samolus cepens Samolus cepens Samolus cepens Samolus cepens (b) | Samolus cepeas Samolus cepeas Samolus cepeas Samolus cepeas Samolus cepeas (b) (concernantly tiles for icon community (concernantly tiles for icon community) | | | HEPSS | 1 | Coals | 700 |
| Sawalus cepens Sawalus cepens Sawalus cepens Sawalus cepens Sawalus cepens Sawalus cepens Scor Community (tics if on icon community) | Sawtolus cepass Sawtolus cepass Sawtolus cepass (b) Con Community tiles if on icon community Con Community | | | is alata | | | 1 |
| Savialité Sor 19 Mol. **Con Community (flex # on icon community) | Sawralled Sp. 19 Ms. Sawralled Sp. 19 Ms. Too Community tites if an icon community; Spends 2 of FEF stale Templates; | | | 200000000000000000000000000000000000000 | | | 1 |
| Source (See 1997) **Con Community (flex if an icon community) | School 2 of PBP 1:AiA 1+moral es | | | KY CEDOUS | | | |
| con Community (flex if on icon community) | Con Community (files if an icon community) | | - | 20. 12 | | | |
| con Community (tics if on icon community) | poends 2 of PBP stale Templates; | | 1 | | | | |
| *con Community (flex if on icon community) | Con Community (Its, if on community) | | - | | | | |
| poends 2 of E8F stale Semolates | poenda 2 of FBF : sala Semolates; | | I | | | | |
| poends 2 of E8F tala Templates | poenda 2 of PBF tale Temolates | | | | | | |
| poends 2 of 88* tala Templates | poenda 2 of EBF train Temolates; | | 1 | | | | |
| poends 2 of 88* tala Templates | poenda 2 of PBP stale Templates | | T | | | | |
| poends 2 of E8F tala Templates | poenda 2 of PBP stale Templates! | | | | | | |
| poends 2 of 88 * tala Templates | poenda 2 of PBP tale Templates | | F | | | | 1 |
| poends 2 of FBF : tal. Templates | poenda 2 of PBF trais Temolates; | | | | | | 1 |
| poends 2 of FBP stale Templates | poenda 2 of PBF :zaia Templatesi | Slora Species (Note on 5st above 3 present) | | to a contract the state of the | 0.00 | 4 | - |
| | entella | notion of Shucetural Plant Community No | poends 2 p | | 4 1 2 1 1 | | |
| | | | | | | | |
| | | | | | | | |

Sheet 3 of 3